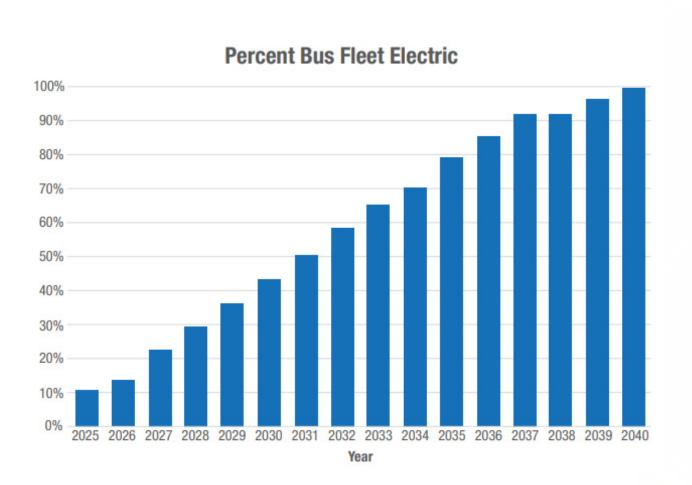


## Agenda

- Ice Breaker!
- Bus Electrification at the MBTA
- Project Purpose and Benefits
- Project Overview
- Project Cost Estimate and Schedule

#### **Bus Electrification Plan**



The MBTA aims to fully electrify its bus fleet by 2040 – one of the most aggressive electrification timelines in the United States – using battery electric buses (BEBs)

- Construct new facility with charging equipment every 2-3 years – \$4.5B investment
- Parallel Electric + Hybrid bus procurements allows for aggressive pace while meeting rider needs
- Massachusetts Climate Law requires MBTA to purchase solely zero emission buses after 2029 and fully electrify fleet by 2040

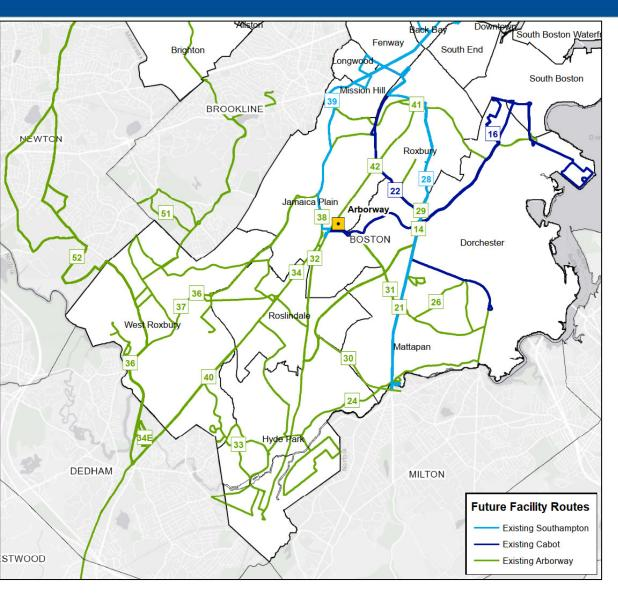
## **Arborway Project Drivers**



The Bus Modernization team identified Arborway as the program's next priority after Quincy, due to the following factors:

- Fleet: Project must be complete ahead of 2028/29 replacements of 118 CNG buses in existing facility
- Equity: Number of routes serving communities with high proportions of low income and POC households
- Condition: Temporary, inadequate, outdoor condition of facility

## **Bus Electrification with New Arborway**



- Expands fleet from 118 CNG buses to 200
   battery electric buses to transition both existing
   routes and additional routes in transit critical
   communities in Roxbury/Dorchester/Mattapan
- Expanded capacity for 60' buses
  - Route 32 to be upgraded to larger buses
  - Existing 60' routes #28 on Blue Hill Ave and #39 on Centre Street – shifted to Arborway and provided with battery electric buses
- 40% of local buses in Boston will be electric upon completion including all bus service in Jamaica Plain, Mattapan, Roslindale, and Hyde Park

## Public Engagement Overview

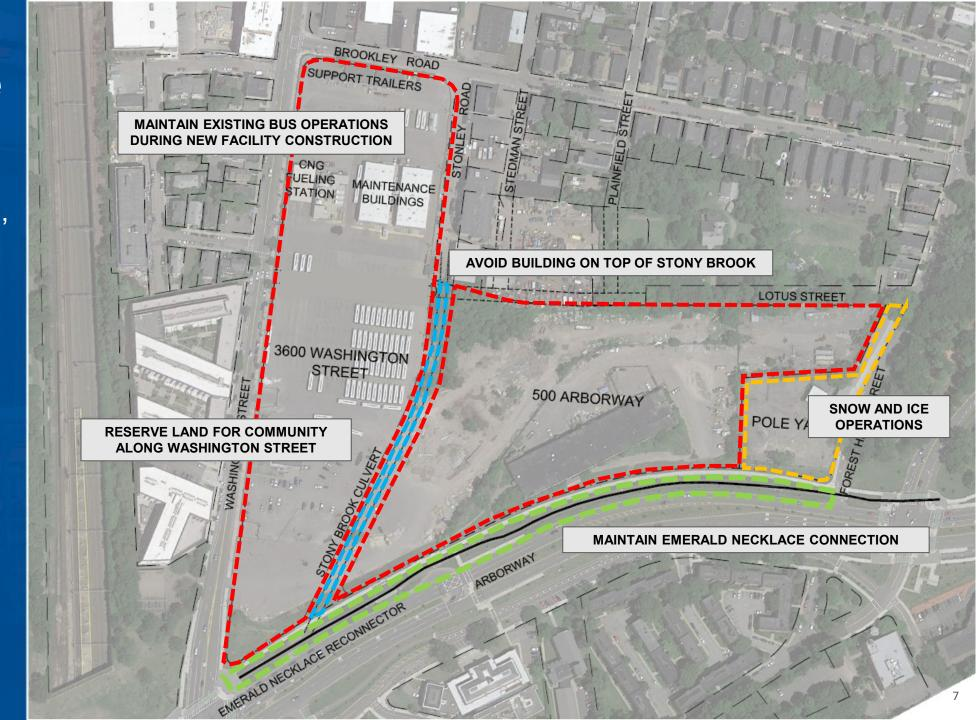
Date	Meeting
9/28/21	Jamaica Plain Neighborhood Council (JPNC) Update
12/9/21	MBTA Kick-off Public Meeting
2/7/22	Greater Mattapan Neighborhood Council Update
3/2/22	Greater Ashmont Main Streets Update
3/14/22	Stonybrook Neighborhood Association Update
3/30/22	Emerald Necklace Conservancy Update
5/9/22	Emerald Necklace Conservancy Update
5/17/22	WalkUP Roslindale Update
6/23/22	Emerald Necklace Conservancy Update
6/28/22	JPNC Update
9/27/22	JPNC Update
1/9/23	Stonybrook Neighborhood Association Update
2/10/23	Emerald Necklace Conservancy Update
4/6/23	Emerald Necklace Conservancy Update
5/22/23	JPNC – Arborway Yard Committee Update

#### **Summary of issues raised to date:**

- Acreage for affordable housing
- Maintenance of critical City of Boston functions
- Site design/Landscape plan and additional green space
- Building design's responsiveness to surrounding environment
- Fleet size/traffic impacts/parking
- Pedestrian/bicycle safety across Emerald Necklace Connector
- Community involvement/feedback

## **Existing Site Constraints**

- Modern, all indoor facilities require large, rectangular shaped footprints
- Stony Brook culvert bisects site
- Washington Street parcel contains existing operations and is preferred for community uses
- City of Boston DPW functions need to be accommodated



### Project Overview

- Two level all-indoor storage and maintenance capacity for 200 battery electric buses
- Modern and safe working conditions
- 6.82 acres dedicated to community uses similar parcel to 2006 plan
- Maintains 1.3 acres
   for DPW functions
- Maintains 1.2 acres
   Emerald Necklace
   Connection







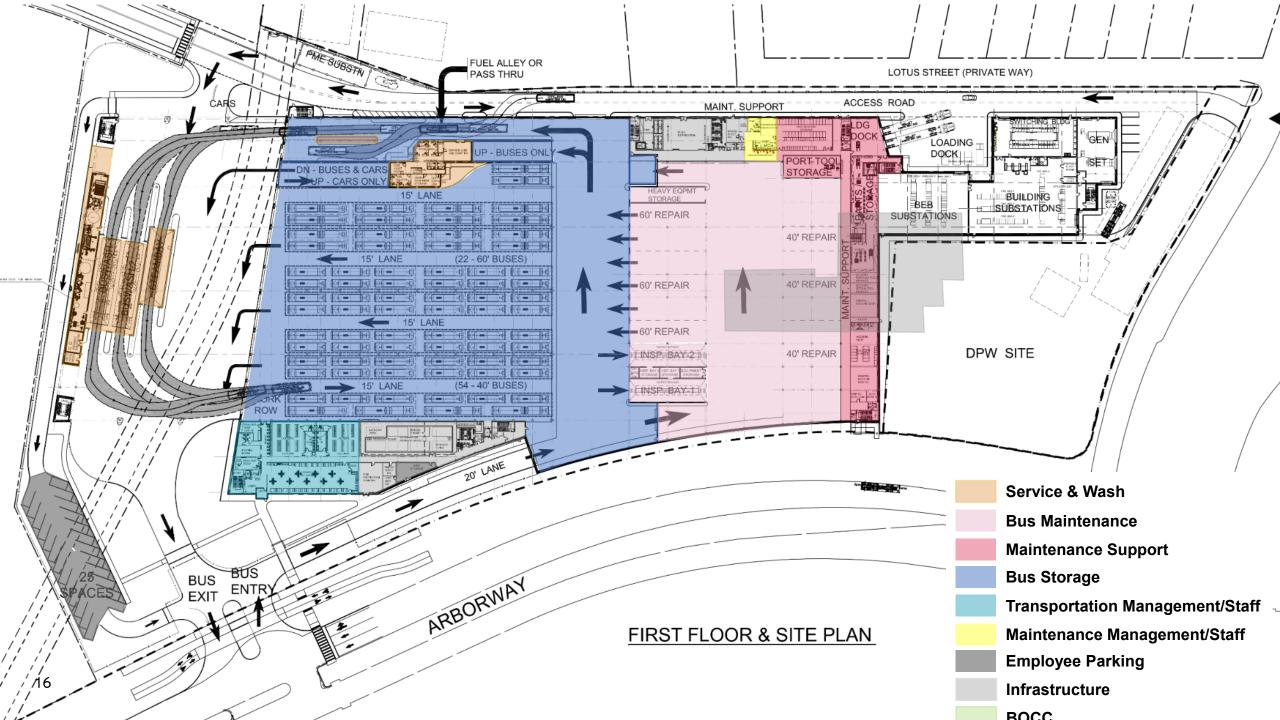


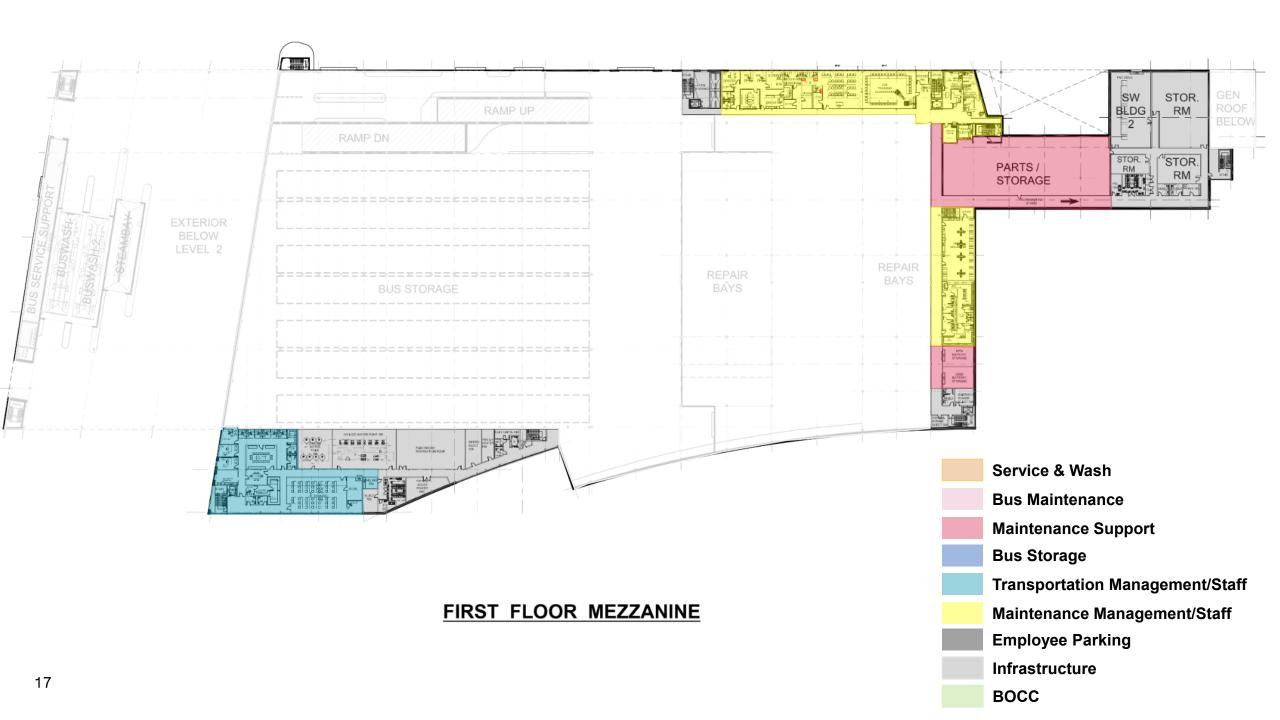


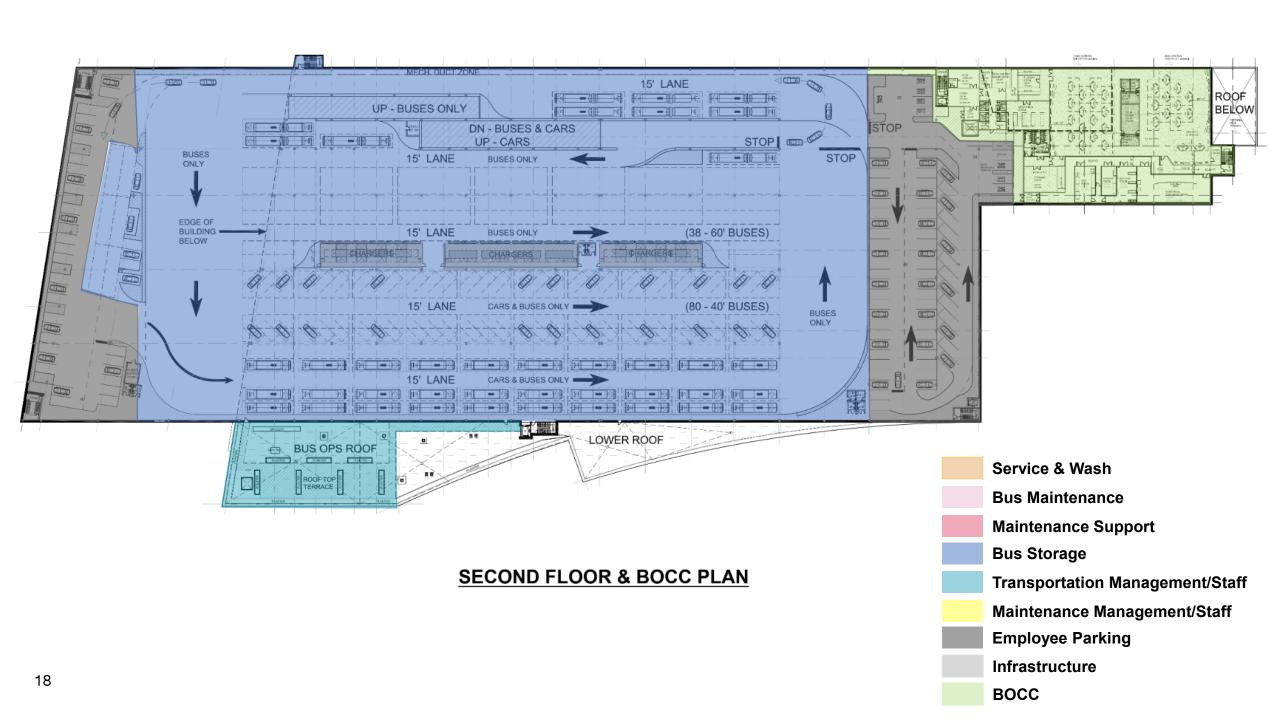












#### Site Access

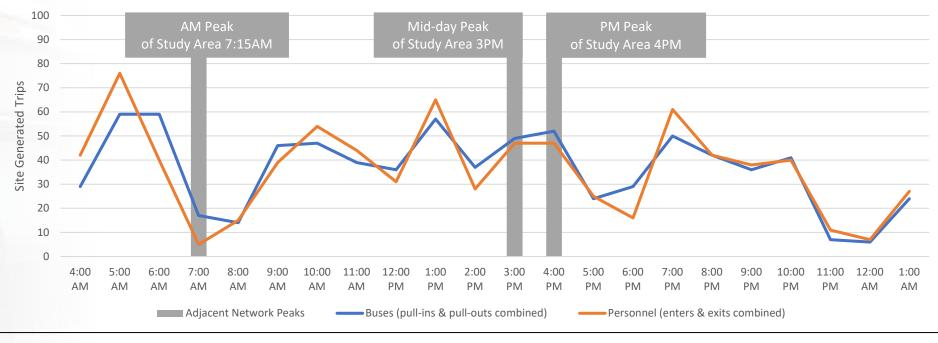
- Narrowed drive aisles to increase green space
- Minimized
   employee parking
   spaces to the extent
   possible
- DCR Construction and Access permit
- Access Option: buses exiting via Washington St.



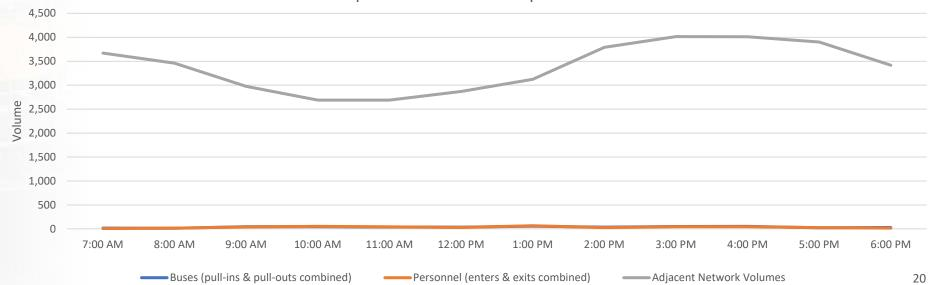
#### Site Access – Traffic Impacts

- Increase bus fleet from 118 to 200 buses, including spares
- Approx. 200 employee parking spaces
- Peak access times for facility occurs outside peak traffic times
  - Approximately 12 buses
     enter or exit the facility ion
     morning peak for Study Area
     – 0.2% vehicles on the
     road at the time
  - Approximately 30 employees and other vehicles enter or exit in that same time period - 0.3% of trips on the road at the time





#### Volume of Washington Street/Arborway Intersection Compared to Future Site Trip Volume



## Concept – Bus Charging

- Overhead charging using pantograph system
- Software will help orchestrate bus charging and dispatch
- Utility coordination to support increased power load
- Evaluate
   opportunities for
   supplemental
   charging along
   routes



Edmonton Transit Service (ETS) battery electric buses charging by overhead pantograph charger.

## Sustainable and Resilient Building Systems

#### **Heating/Cooling**

- All electric system meets latest building code standards and carbon reduction strategies
- Sized for future cooling needs based on climate projections

#### **Power**

- Building load and bus charging requires significant power infrastructure and coordination with Eversource
- Redundant power feeds from separate substations support resiliency

#### Water

- Water reclamation system designed to reuse up to 63% of water in bus wash, with an additional rainwater harvesting system for added benefit
- Conducted extensive modeling to size stormwater systems based on future, heavier precipitation expected with climate change

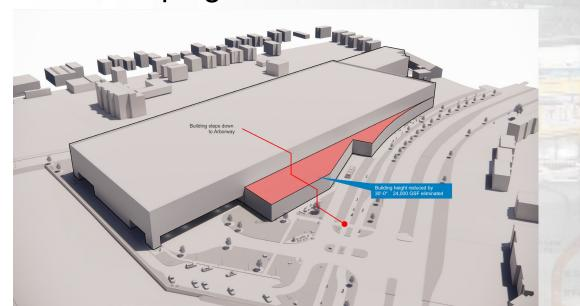
#### Recent Modifications + Future Considerations

## Change Based on Stakeholder Feedback

- Reduced height of 2<sup>nd</sup> level (above front space, Back-up OCC)
- Reduced height by two feet
- Reduced footprint of surface parking lot and adjusted circulation
- Narrowed drive-access along Arborway/increased green space
- Added delivery truck exit at Forest Hills Street
- Refined façade design

#### **Future Considerations**

- Location of surface parking
- Façade design
- Standard operating procedures for bus exits
- Landscaping



### **Preliminary Cost Estimate**

- Project budget will be set at 30% design in alignment with Federal Transit Administration Guidelines
- Construction cost estimate does not include all project costs – professional services, utility service upgrade, MBTA internal costs, project contingency
- \$36M in funding already available for professional services
- Construction funding to be requested in Fall 2025

Description	Cost
Bus Facility	\$296M
Back Up OCC (equipment only)	\$14M
Direct Construction	\$310M
Contingency (30%)	\$93M
Construction with Contingency	\$403M
Escalation (18.7% - mid-point 2027)	\$75M
CM Fee (est. 3.5%)	\$16M
Construction Total	\$495M

# Timeline / Public Process and Next Steps

- Preliminary Design Now– July 2023
  - Coordination with City of Boston, BWSC, Eversource, and DCR (mid-June)
  - 15% public meeting (today)
  - Open House at Forest Hills Station 6/28
  - MEPA Notice of Project Change Publication 7/10
  - Incorporate feedback from internal and external stakeholders
- Final Design Phase Summer 2023 2025
  - Award contract at July 27 Board Meeting
  - Continued stakeholder and public engagement
- Targeted Construction Start 2025
- Targeted Completion end of 2028

