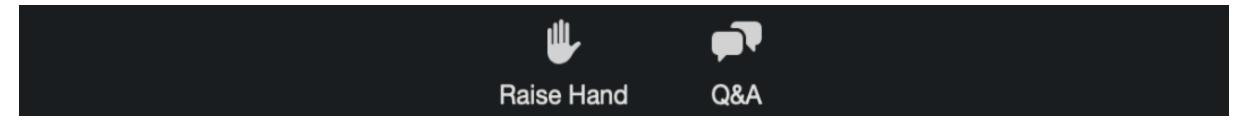


Virtual Public Meeting | E Branch 28-Day Full Access

Track & Intersection Upgrades (August 2-29, 2021)

July 14, 2021

Virtual Meeting | Overview



- Use the "Q&A" button to submit a typed question or comment
- Press the "Raise Hand" button to share your question or comment verbally. Wait for the moderator to recognize and unmute you before speaking.
- If you have joined by phone only, you may "raise your hand" by pressing the star button and then nine (*9)


After you speak, we will lower your hand and you will be muted to allow the team to respond and provide opportunities for others to participate

Comments may also be sent to GLT@mbta.com



Agenda

- Green Line Transformation Overview
- E Branch Track and Intersection Upgrades
- Construction Sequence
 - Traffic Management
 - Alternative Service
- Making Connections During Construction
- Community Engagement & Outreach



Level 0

Safety & State of Good Repair (SGR)

Transformative Outcomes

- Minimize risk of service disruptions
- Reduce speed restrictions
- Bring assets to state of good repair

Level 1

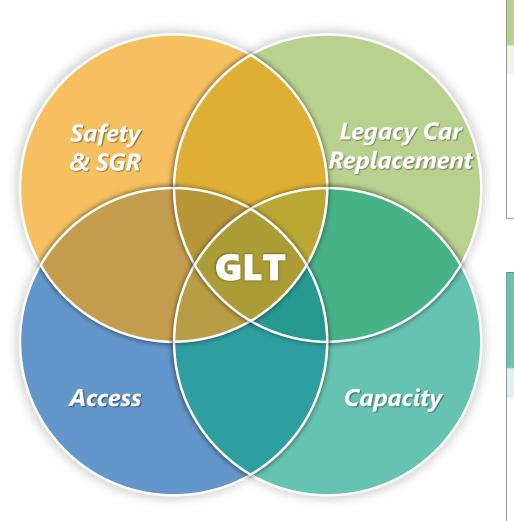
Accessible Stations

Transformative Outcomes

- New or upgraded platforms
- Compliant height, width & slope
- Barrier-free pathways & wayfinding
- Detectable warning panels

Levels of Transformation

Achieving Multiple Goals



Level 2

Legacy Car Replacement

Transformative Outcomes

Operate and maintain single Type 10s

- More efficient O&M
- 100% of Green Line trains accessible
- More **equitable** across the Green Line

Level 3

Increased Capacity

Transformative Outcomes

Additional vehicles and infrastructure for two-car Type 10 operation

- Increase core capacity of subway
- Reduce headways and journey time
- Expand yards and facilities

Green Line Transformation | What We Accomplished

Improved the Green Line *quality of service* for all riders

2019-2020: Executed significant **Safety & State of Good Repair** (Level 0) improvements during construction

- ✓ Replaced 12 miles of track (25% of System)
- ✓ Upgraded 45 Vehicle Intersections and Pedestrian Crossings
- ✓ Replaced 10 units of special trackwork on the D and C Branches





E Branch 28-Day Full Access Closure | Heath Street - Brigham Circle



- Green Line Closed Beyond Brigham Circle (28 Days, August 2 29, 2021)
 Green Line operates as normal up to and including Brigham Circle
- Replacement of 4,000 Feet of Embedded Track
 New pavement, subgrade, ballast, ties, running rail (East of South Huntington Curve Brigham Circle)
- Tremont & Huntington Intersection Upgrade (7 Days, August 18 25)

 Open to emergency vehicles only

Benefits | What will be different when the work is completed?



The Impact

Improves the ride, walkability, and appearance of the Mission Park area



Access and Safety

Better surface for riders, drivers, bicyclists, pedestrians



The Trip

Faster trip from speed restriction removal



The Experience

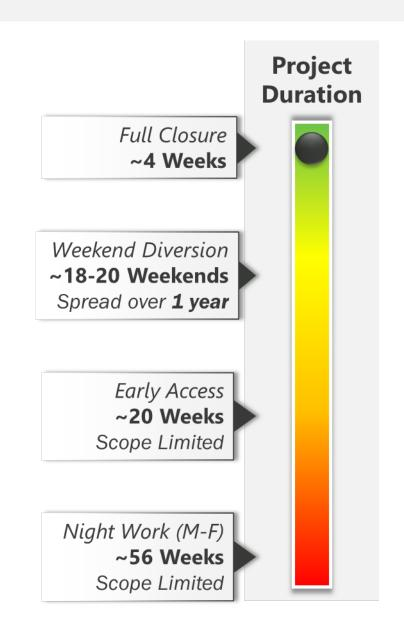
Smoother and quieter for riders and residents



Acceleration Strategy | Condensed Schedule

28-Day Full Access Closure is more efficient than 1 year of weekend diversions or night work

- Improves work site safety
- Allows complex work that cannot be done over a weekend or overnight
- Eliminates repeated setup/breakdown time
- Reduces overall duration of impact to the corridor
- Saves time and resources



Municipal and Stakeholder Coordination | Supporting the Community

- City of Boston and Office of Neighborhood Services
- Medical Academic and Scientific Community Organization (MASCO)
 - Brigham and Women's Hospital
 - Mass Eye and Ear
- The Fenway Alliance
- VA Boston Healthcare System
- New England Baptist Hospital
- Mission Hill Main Streets Association
- Elected Officials







Beth Israel Lahey Health

New England Baptist Hospital



Construction Sequence





E Branch Timeline*		JULY										AUGUST																											
L Dianch innenne	19	20	21 2	22 2	3 24	4 2	5 2	6 27	28	29	30	31	1	2	3	4	5	6	7	8	9 1	0 1	1 12	2 13	14	15	16	17	18	19	20	21	22 2	23 2	24 2	25 2	6 2	7 28	29
O Prep-work (9pm-5am)																																							
St Albans Rd to Mission Park Garage																																							
S. Huntington Ave to Frawley St																																							
2 Mission Park Dr to Fenwood Rd																																							
■ Tremont St Intersection [‡]																																							


- *Schedule subject to change with weather conditions and in accordance with public health directives
- Tremont St Intersection workzones to extend back to Fenwood Road
- ‡Evening of August 18 to morning of August 25

Prep-work (9pm-5am) | St Albans Rd to Mission Park Garage



July 19 – August 1 (Nights, 9pm to 5am) Work includes:

- Welding rail together and preparing the area for the upcoming construction
- Rail storage in parking spaces along Huntington Ave Westbound (St Albans Rd to Mission Park Garage until August 8)





Typical Work Zone | Huntington Ave







- Contractor to occupy center lanes to replace track and repave road
- One lane, each direction for passenger vehicles and buses
- Parking will not be permitted along the work zones during construction (24/7)

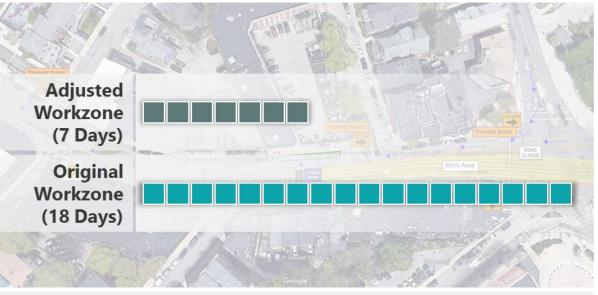


Huntington Ave | between South Huntington Ave - Francis St/Tremont St



Advance Coordination | *Local Businesses*





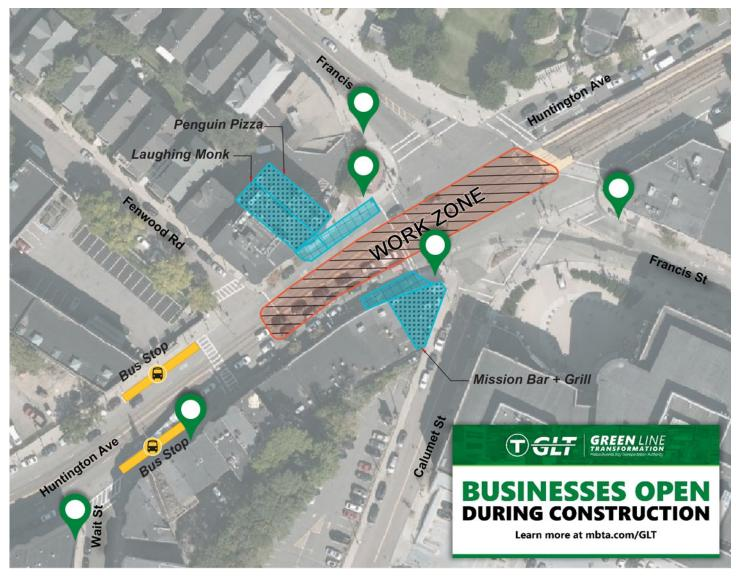
- ✓ Outreach to local businesses to communicate the impacts of the closure
- ✓ Onsite meetings with business owners

✓ **Reworked workzone plan to reduce impacts** on the restaurants from 18 days to 7 days

Brigham Circle | Supporting Local Businesses

During the closure, GLT will:

- Have daily presence in the area to follow-up on local concerns
- Place "Businesses Open During Construction" signs to support local businesses (9 along Huntington Ave)
- Ensure that we take every opportunity to conduct the work as quickly as possible



Minimizing Noise











The loudest work will occur when crews cut rails with a saw and tamp the track to the proper elevation

We use several strategies to minimize noise disruptions for neighbors

- Using self-adjusting backup alarms, silencers, or mufflers on equipment
- Limiting truck and equipment idling
- Lining dumping bins, hoppers, and trucks with sound-deadening material
- Using noise blankets and shielding where possible

We monitor noise levels and respond to all noise complaints. If you would like to report a noise issue, please call the 24/7 hotline at **508-676-3517**



Making Connections During Construction



Maintaining Access | *Traffic Management Plan*



Vehicle Access

- Advance Warning Signs for general traffic to detour from construction
- **Police detail to maintain emergency access** through Francis St/Tremont St intersection
- U-Turns allowed at Longwood intersection, with police detail
- Support delivery access for local businesses and shops (loading zones)



Bus Access

- Route #39 bus to operate at existing stops
- #66 bus northbound bus will be detoured via St. Alphonsus St and Longwood during Francis/Tremont intersection construction

Maintaining Access | *Traffic Management Plan*



Pedestrian Access

- Maintain pedestrian access and crosswalks at each end of the work zone
- Officer enforcement to assist pedestrians through each intersection





Alternative Service | *Enhanced Route 39 Bus Service*





Additional MBTA bus service **between Heath St and Brigham Circle** will supplement the E Branch schedule

• Free for riders boarding between Heath St and Brigham Circle

Route 39 Service	Enhanced Service
Peak Period	5-10 Minutes
Non-Peak Period	8-10 Minutes
Weekends	10-12 Minutes



For the health & safety of our riders, bus service will be monitored and adjusted to reduce crowding



Community Engagement & Outreach



Community Engagement | *Keeping Riders and Stakeholders Informed*



- ✓ Posted project details on website (mbta.com/glintersections)
- ✓ Distributed 5,000 Flyers in 3 Different Languages
- ✓ Virtual Public Meeting
- ✓ Responding to Questions GLT@mbta.com (ongoing)
- ✓ Weekly Reporting on MBTA.com/glt (Fridays)



Stay Connected

Ask Questions and Be Informed



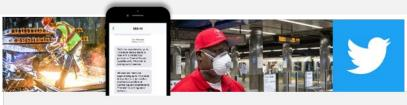
Alternate Routes and Transit Options



- ✓ Contact GLT@mbta.com
- Call 24/7 noise hotline:508-676-3517
- ✓ Follow on social media
- ✓ Subscribe to alerts mbta.com/alerts
- ✓ Check website for up-to-date info mbta.com/GLIntersections

- ✓ Regular Green Line service west of Brigham Circle replaced by enhanced Route 39 bus service
- Accessible pedestrian
 pathways well-marked during
 closure
- Advanced messaging signage for drivers

Contact us at: **GLT@mbta.com www.mbta.com/GLT**

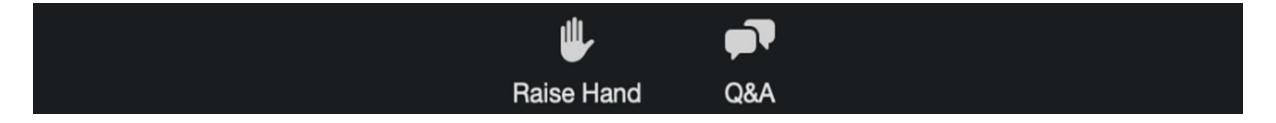


Online & Social Media

Service Alerts Project Updates



Virtual Meeting | Overview



- Use the "Q&A" button to submit a typed question or comment
- Press the "Raise Hand" button to share your question or comment verbally. Wait for the moderator to recognize and unmute you before speaking.
- If you have joined by phone only, you may "raise your hand" by pressing the star button and then nine (*9)

After you speak, we will lower your hand and you will be muted to allow the team to respond and provide opportunities for others to participate

Comments may also be sent to GLT@mbta.com

